

Comprehensive Plan Committee Agenda

May 1, 2024

6:30pm – Meeting

At Broadcast Studio & via ZOOM

1) Call to order

2) Minutes of Previous Meeting

- a) <u>April 3, 2024</u>
- 3) Public Comment

4) Old Business

a) Future Land Use Results

5) New Business

- a) Comprehensive Plan Marketing Opportunities June 11 Elections
- b) Local goals & policies workshop

6) Next Meeting Date

a) June 5, 2024

7) Comp Plan Committee's Comment

8) Adjournment



Comprehensive Plan Committee Minutes

April 3, 2024

6:30pm – Meeting

At Broadcast Studio & via ZOOM

Committee Members Present: John Clark, Greg Foster, Kaela Gonzalez, Peter Leavitt, Frank McDermott, Shawn McKillop, Danelle Milone, John Rand, Jackie Sawyer

Committee Members Absent: none

NSP Staff Present:

Kate Burch, Planner

Sam Peikes, Planner

Town Staff Present:

Sue Look, Town Manager Chris Hanson, Assistant Code Enforcement Officer Sandy Fredricks, Recording Secretary Melanie Fernald, Town Clerk

1) Called to order at 6:30pm by Co-Chair Gonzalez with a quorum present

2) Minutes of Previous Meeting

a) March 6, 2024

Motion to approve as presented by Mr. Leavitt. Seconded by Mr. McDermott. **Unanimously approved**

3) Public Comment

None

4) New Business

a) <u>*Windham Economic Development Director, Tom Bartell</u>

Mr. Bartell spoke about his role with the Town of Windham as the Economic Development Director for 15 years. Was a Town Councilor for 12 years also. Served as the Executive Director of the Windham Economic Development Corporation

Gave some background on his work in Windham and their Comp Plan

Corporation works to market the Town, to show others what the Town has to offer to businesses, etc. Communicate with newer small businesses on how to establish and grow the business. The Economic Development Department works more on Planning & Town staff to help ensure that ordinances, zoning and infrastructure are positively affecting the business development in the Town. He emphasized how important it is to know who we are and what we want/need.

Several questions were asked and answered:

Windham has several impact fees on development; developers often pass along the cost of the fees, so there are positives and negatives. Windham has a Comprehensive Plan which was updated in 2013. Windham used Michael Crane of Crane Associates in Vermont for a consultant in the development of their Comprehensive Plan. Windham Planning staff were the drivers of the plan, with a Long Range Planning Committee. When issues arise and are discussed and resolved, it's always best to include as many as possible - developers, planning board, staff, neighbors. Anyone and everyone is involved in seeking out and applying for grants and TIF funds.

b) Future Land Use (FLU) Workshop Participant Comments

Kate Burch and committee members spoke to the results of workshop and feedback they heard. Some are concerned about the change of use of White Pines Inn and the impact of that. Other participants showed a misunderstanding of what "growth area" means – it's not necessarily development and expansion, could mean an area of improvements and investment. Community turnout was impressive, and the feedback shared by participants raised concerns that the committee has maybe not considered yet.

Kate Burch shared slides on the survey feedback information gathered. Will be keeping the survey open until end of next week.

c) Vision Statement

Chair Gonzalez and Mr. Leavitt noted that comments gathered should have an impact on the statement. Discussed where those ideas should be captured – in the Vision Statement or in another section of the plan.

Discussion about whether to include names of every body of water or just refer to them generally, lakes and ponds and rivers – or too many? This community is unique with the number of bodies of water.

Motion to accept the draft Vision Statement with the addition in paragraph 1 of the Statement to read "Our identity as a place of peaceful respite from the more hectic energy of the larger centers within the region can only be maintained by dutifully stewarding the local and regional natural resources of Sebago Lake, Panther Pond, Crescent Lake, Raymond Pond, Thomas Pond, Nubble Pond, Notched Pond, and all their tributaries, Raymond Community Forest, Morgan Meadow, and Rattlesnake Mountain." Seconded by Clark

Unanimously passed

d) Introduction to Goals, Policies & Strategies

Kate Burch spoke about step in process where we decide on steps to put this into

action.

Goals are supported by Policies, and Policies are supported by Strategies.

Goals are the community's ideas, and high-level aspirations. Policies (or objectives) are general statements in support of the goal - some state-required policies will need to be included, with regional coordination.

Strategies (or action items) are very specific tasks or actions to implement policies – state required strategies & local strategies; regional coordination. Assigned to an individual/group with some prioritization

Homework for the Committee: prep list of 3-4 high level goals & 10 policies for the May meeting – email them to Kate Burch a few days before the meeting

Ms. Milone asked about State requirements, Kate said to focus more on what the committee/community wants

5) Next Meeting Date

a) <u>May 1, 2024</u>

6) Comp Plan Committee's Comment

Mr. Leavitt encourages residents to share their ideas in the Future Land Use Survey online; hopes for a bigger showing/input; when compiling the Comprehensive Plan, keep implementation in mind – stay focused on a reasonable number of attainable goals

Ms. Gonzalez thanked those who have attended meetings and have given input

Mr. Rand suggested that Public Comment be reopened.

7) Reopened public comment.

Christine Waters found the Comprehensive Plan meeting very insightful; agreed with the misconception among the general public about what "growth" means - expansion vs improvement. Seems that more education is needed around that.

Chase Curtis, 22 Merrill Road, would like more data on the 256 permits issued for residential development and 2 permits issued for commercial. Of the 256 residential developments, how many were for development of vacant lots, and how many were for improvement/reconstruction of existing buildings?

8) Adjournment

Motion to adjourn at 7:55 pm by Mr. McKillop. Seconded by Mr. Foster.

Unanimously approved

Respectfully submitted,

Melanie Fernald, Town Clerk





Raymond Future Land Use Workshop & Survey Results and Analysis April 2024



Future Land Use Workshop

The Comprehensive Plan Committee (CPC), with assistance from North Star Planning, held a Future Land Use workshop March 19, 2024 from 6-8 PM at the Public Safety Building in Raymond. The goal of the workshop was to collect input from community members on future preservation, growth, and investment to assist in drafting the Future Land Use Plan. Approximately 80 people attended the workshop.

The workshop began with a formal presentation from North Star Planning that described the work on the plan to date, explained the purpose of the Future Land Use Plan, and detailed the three Future Land Use scenarios participants would react to.

Following the presentation, participants explored stations around the room prompting them for feedback about different future land use scenarios, and had the opportunity to create their own scenario.

The week of the Future Land Use Workshop, Raymond also held a Planning Board meeting about a zoning change in the Route 302 area. Many people who attended the Future Land Use Workshop were residents in the 302 area who had concerns about the zoning change and wanted to provide input into long-term planning for the town.

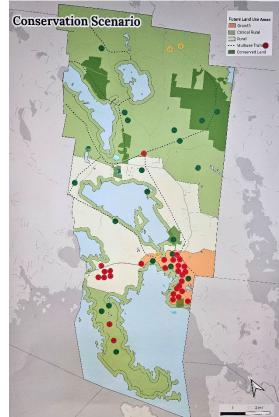
Future Land Use Scenarios

Conservation Focus

The Conservation scenario focused all growth in one area around Route 302, prioritizing strict limits on development to shoreland and rural areas.

Overall, this scenario received 22 positive reactions and 27 negative reactions. Six negative post-it note comments all discussed limiting growth on Route 302 and near Sebago Lake. People viewed the large critical rural area in North Raymond positively (8 likes, two maybes) and the 302 growth area negatively (18 dislikes to 1 like.) Views on the substantial shoreland area around Raymond Cape were mixed, with 3 people in support and 2 opposed.

Additional comments included concerns about increased traffic; the need to protect Raymond's natural resources including Rattlesnake Mountain,



Pismere Mountain, and Black Cat Mountain; the need for more trails and trail connections in North Raymond; and concern for private property rights if large areas are deemed "Critical Rural" or prioritized for conservation.

	Positive	Negative
Conservation Scenario Comments	4	6
Raymond Cape Shoreland Critical Rural Area	3	2
Multiuse Trails	2	2
302 Growth Area	4	18
North Raymond Critical Rural Area	8	
Rural Area status quo	1	
Total	22	27

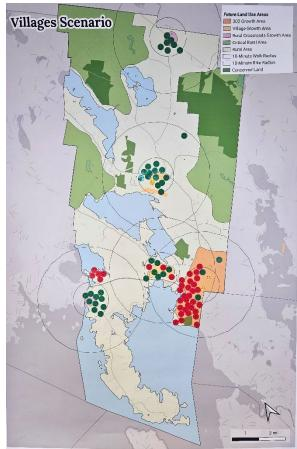
Conservation Scenario Responses

Village Focus

The Villages scenario proposed a return to Raymond's historic pattern of multiple village centers, with new growth and investment around walkable village centers of different scales, and large blocks of undeveloped land conserved.

Overall, this scenario received 46 positive reactions and 27 negative reactions. The Webbs Mills village area received the most positive reactions (12) and no negative reactions. The 302 growth area received the most negative reactions (29) and 3 positive reactions. Both Raymond Cape Village and North Raymond Village received positive reactions and no negative reactions.

Comments on the map included concerns about water protection in growth areas that include bodies of water; concerns about traffic and road safety; the need for improved infrastructure for villages; and a comment that growth and dense growth should not be promoted.



	Positive	Negative		
Village Scenario Comments	9	7		
North Raymond Village Growth Area	7	0		
Webbs Mills Village Growth Area	12	0		
302 Growth Area	3	29		
Main St Village Growth Area	7	3		
Raymond Cape Village Growth Area	8	0		
Total	46	39		

Village Scenario Responses

Corridors Focus

The Corridors scenario showed less concentrated growth, with new development and investment along major corridors and in existing village areas, while rural parts of town remain unchanged.

Overall, this scenario received 20 positive reactions and 42 negative reactions. The Webbs Mills growth area received the most positive reactions (6) and 1 negative reaction. The 302 growth area received the most negative reactions (27) and 5 positive reactions. Transition and growth areas pictured along Route 85 and Route 302 only received 1 positive reaction each, with 6 and 4 negative reactions, respectively.

Comments on the map included the need for traffic improvements on Route 302 and Mill Street; bike and pedestrian safety concerns; water protection; the need for increased open space; and the difficulty of businesses in town to be successful year-round.



	Positive	Negative
Corridors Scenario Comments	4	3
Webbs Mills/85 Growth Area	6	1
85 Transition Area	1	6
302 Growth Area	5	27
302 Growth Area	1	4
Main St Village Growth Area	3	1
Total	20	42

Corridors Scenario Responses

Comments and Suggestions

The most common comment was the need for water quality protection from the impacts of development (13 comments), specifically near Sebago Lake (6 comments.) Additional suggestions from attendees included:

- Add a crosswalk across Rt 302 to Raymond Beach
- Require 2+ acre large lot residential everywhere
- New secondary roads to shift traffic off 302/85
- The Circle K/strip mall needs traffic lights
- Reduce speed limit to 35 mph on Route 302 past the public safety building
- Preserve the community garden

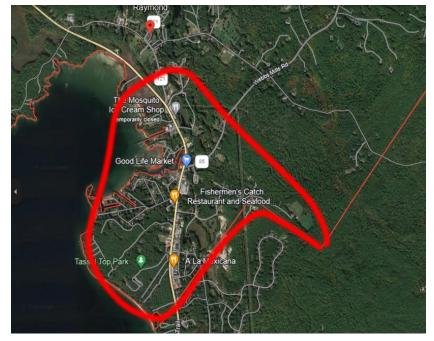
Future Land Use Survey

Following the workshop, a Future Land Use survey was made available online and publicized through the Comprehensive Plan website and email list. The survey was available from March 20 through April 16 and received 135 responses. The survey asked questions about development, investment, preservation, and natural resource conservation in different geographic areas of Raymond.

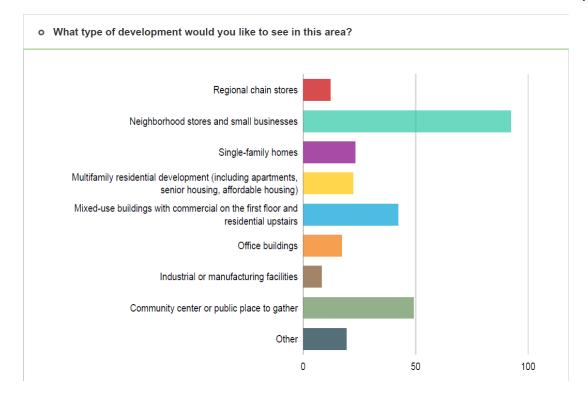
302 Core

This is the area of Route 302 in Raymond that borders Windham's commercial area. Today, this area is mostly auto-oriented development with businesses that serve both residents and visitors.

Respondents were asked what kind of development they would like to see in this area. The top response was neighborhood stores and small businesses. The least selected response was industrial and



manufacturing facilities, along with regional chain stores. Regional chain stores are the primary type of development on Route 302 today.



In the "other" category, the most comments were concerns about protecting water quality in Sebago Lake from the impacts of development on the Sebago Lake side of 302 (17 comments), followed by comments that no new development should happen in this area (14.) Additional comments suggested the area should have design standard (2), trees/green space/parks (5), and the desire for a playground.

Respondents were asked an open-ended question about what kind of transportation improvements they'd like to see in the area. Comments largely concerned traffic, the need for sidewalks and bike lanes, as well as summer traffic and the lack of a bus.

- Quality intervention sort linked busy linking additional Mill routes Reduce housing congestion. more desig help. 1930s worse Windham boats Intersection lake Raymond. shuttle added Add Expand tourist park Naples Key life is. sides stops roads Enforcement access Alleviate seniors everywhere. _{area.} road Raymond 121 afternoor fix & existing Region Portland local road. boat longer good route turning parking love light bypass summer increased congestion 302 safety (2 Rte Return turn trails 85 small St pedestrian flow parts ride speed lane make Rt. spaces areas people widening paths privately public widen lanes. S accommodate Walking transportation adding safe circle storages fire Plaza Lakes feel service transportation. lights minimize traffic. feedback maintenance Main ways area Improve buses Friday launch alternative Paths. Portland. load/unload water share backups Webbs Slow tree lots congested maior clogged overhead better. times
- o What kind of transportation improvements would you like to see in this area?

Respondents were asked what places in the 302 core area should stay the same as they are today. The most common response was local businesses (such as Good Life, the Mosquito, etc.), with 17 comments. Parks and beaches were the second most popular response (10.)

Respondents were asked what green spaces, parks, natural areas, or water access points that should be conserved in the 302 core area. The most popular response was parks and beaches (52), followed by protecting water quality (20), and preserving all undeveloped land (10.) Preserving water access was mentioned 8 times, with responses that included the need for more water access, water access for Raymond residents only, and improving or providing more enforcement for the town boat ramp and parking area.

Other suggestions in the comments for the 302 core area included:

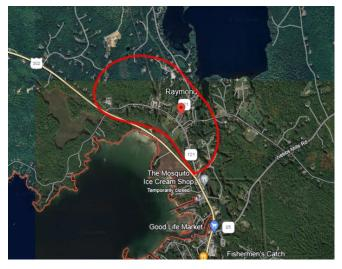
- More sidewalks and trails to connect the parks and water access points
- A music venue at the waterfront park
- Playground
- More picnic tables

Raymond Village

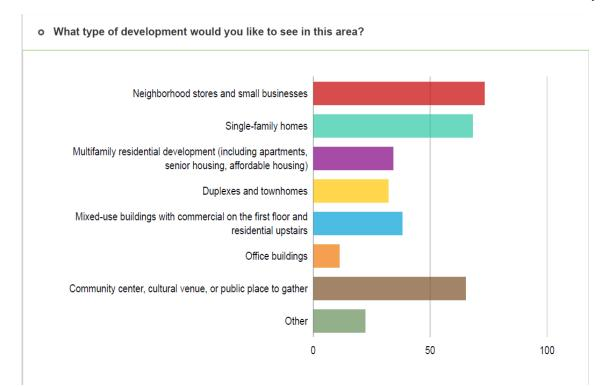
This is Raymond's historic Main Street. Raymond's library and some businesses are located here, but the area is mostly residential.

Respondents were asked what kind of development they would like to see in this area. The top response was neighborhood stores and small businesses, single family homes, and a community center. The least selected response was office buildings

In the "other" category, responses included senior housing (2), parks and trails (3), and comments that no new development should happen in this area (10.) Additional ideas included more trail



connections in this area, that townhomes could be appropriate housing here, and suggestions for a music venue and a skate park.



Respondents were asked an open-ended question about what kind of transportation improvements they'd like to see in the area. Comments largely concerned the need for bike lanes, sidewalks, more paths and trails, and the need for a bus or shuttle.

		condition	Sidewalk	(1) maintai	ned	extremely pa	rt _{(NOT} way) a	dvisable. friendly	Main
	umber cov		vices. Pa	aths 🛯	pedestria	n _{spaces}	secondary bus/s		Crosswalks ops setting.
fast	tra	nspor	rtation	walk	ind shu	ttle suffici		Sidewalks;	erstand flow.
res	idential		🛯 area 🛛	k. 🔳 📕 auto	-	traffic "	limits. Wide	ⁿ future building	path area. signage
	nsion		ewa	alks	Dil		Route small	3	Lakes
orne	(2				DI			nior lanes.	leave valkways
W	indham	side 🕻	bublic	roads	road	walk		ing aging good	shuttles
Sid	lewalks!	towns. ard ? towr	¹ lanes	Raymon	d 2 peop	le St Bus	S None.	sufficient.	
finish	traffic.	nearby C	Fire		partisi	is. maching		treet lower ^{turnpike;}	shopping
inclu		development	t trails.	anking		lights. ghout. drivers	visit great	existing	frequent candidate
bio	Lycie	throughout; enforce	transportation.	,			land/building isolated afford	structures lane.	Continue
(2)	11600	re	esponses remain Safe	n	n-friendly	ewalks, changed	core see.	able	minimum
		br	isinesses	housing cente	er	ooat walkways.	Naples	ommercial Curren Extend	t improve

Respondents were asked what places in the Raymond Village area should stay the same as they are today. The most common response was everything (22 comments), followed by the historic

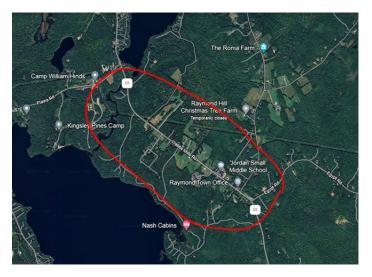
architecture (10), the library and community buildings (9), and the area's open space/natural areas/wetlands (8.)

Respondents were asked what green spaces, parks, natural areas, or water access points that should be conserved in the Raymond Village area. The most popular response was protecting water quality (8), the Mill Street fields and area parks/athletic facilities (8), followed by Panther Pond/Panther Run (7), and the Mill Street Dam/water access (5.)

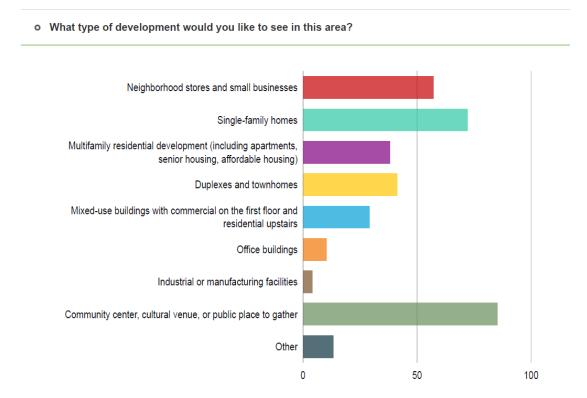
Webbs Mills

This area surrounds Raymond's municipal facilities and schools. Historically, this was one of Raymond's villages.

Respondents were asked what kind of development they would like to see in this area. The top response was a community center, followed by single family homes, and neighborhood stores and small businesses. The least selected response was office buildings



In the "other" category, responses included nothing (6), a park (2), reuse of the middle school building (2), more trails, a music venue, and a skate park or other places for kids to hang out.



Respondents were asked an open-ended question about what kind of transportation improvements they'd like to see in the area. Comments largely concerned the need for sidewalks, as well as bike infrastructure, trails, improving road safety, and the need for a bus or shuttle.

o What kind	of transporta	tion improver	ments would y	you like to se	ee in this are	a?	
Major Compl Raymond MPH eat MPH! impose Check condition Blind intersection attached	waiting signage concerns sible issue. Single	ool Comm	unity _{lanes}	service sch	lowered	noted ride housing light	Higher Windham areas connecting ting. (library ar Enforce
leave Rd: night signs bus/shuttle places rural coming exp town. do	anding unsafe	^{ig} walkin _{great} tov parking 40 eneral SPE	ng Are	a Bik	²⁵ shuttles. ails. Add sho	Mills _{area. ho} portation development ^{is.} Middle leavin ulder crosswalks	schools esp. night. core
increased recreational limit/design	please. lots. Regions centric play".	limit. conflicted happen paint sidewalks.	shoulders	rain rs/bikers. interv	stop Walk ventions <mark>dept.</mark> tored ^{re-opened}	ways fields nothing. cento idea destination	er sports Naples frequency van "Slow.

Respondents were asked what places in the Webbs Mills area should stay the same as they are today. The most common response was everything (14 comments), followed by keeping the

middle school open (8), turning the middle school into a public facility (8), area natural resources (7), the rural look and feel (5), and the views (4.)

Respondents were asked what green spaces, parks, natural areas, or water access points that should be conserved in the Webbs Mills area. The most popular responses were everything (7) and Crescent Beach/Crescent Lake (7.) Additional suggestions included the need for a new park or playground in this area (6 mentions), protecting natural resources (5), and more trails and trail connections (3.)

North Raymond

This area of Raymond is rural, with many conserved lands and large, undeveloped areas, and primarily singlefamily homes on large lots.

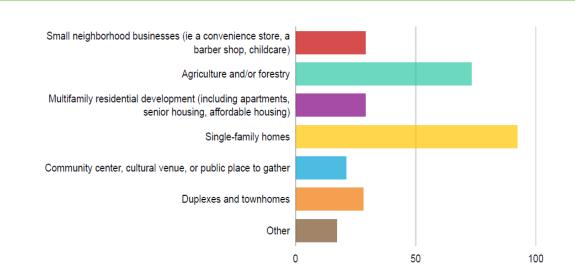
Respondents were asked what kind of development they would like to see in this area. The top response was single family homes, followed by agriculture and forestry. The least selected response was a community center.

In the "other" category, responses included open space and conserved land (8), organic agriculture, a solar farm, and wind turbines. Another comment said there should be no solar farms. 5 comments discussed how there is a



lot of land in North Raymond and therefore some more development might be appropriate for the area. One commenter suggested clustering development to preserve natural resources, while another said they do not want to see clustered development.





Respondents were asked an open-ended question about what kind of transportation improvements they'd like to see in the area. Comments focused on the need to improve roads and address speeding, as well as infrastructure for safer biking and walking

Community properly Maintain service move bus/shuttle unsafe! safer NA glamorous tree down! spa previously land.	family conserve parks lowering Ditch Trails SPEC ight safe	orth ^{bike} lighti	walkir Raymo	nsidered Widening condition hig	state intersection tracts les cases. sense critical Pond
Current impr put limit? impr van justify right?) transit. Single dangerous dense maintained Ledge transportation. trails.	access town bus larger cream r Land design creating disel lower parking. roads. turning auto	scent make we sufficient place Slow highw	huttles. bus wider paths ^{enforcen} vay ^{walkers/bikers.}	IC -> paved Transportation remov ? lots church respect nent vehicles preserved. Safer s stops commission trimming	ted lane system stated Busses mildly. accommodate g Bikes

Respondents were asked what places in the North Raymond area should stay the same as they are today. The most common response was everything (23 comments), followed by natural resources (17.)

Respondents were asked what green spaces, parks, natural areas, or water access points that should be conserved in the North Raymond area. The most popular responses were everything (26). Other responses included large undeveloped blocks of land (7), creating more trails (7), more water access (5), and natural resources (5.)

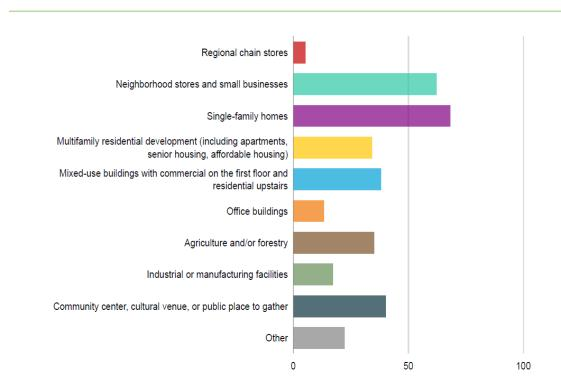
Transportation Corridors

These are the primary transportation corridors that connect and take people through Raymond. In general, the development along these corridors is residential. Raymond's two existing industrial zones are located off Route 302 and Route 121 (Meadow Rd.)

Respondents were asked what kind of development they would like to see in this area. The top response was single family homes, followed by neighborhood stores and small businesses. The least selected response was regional chain stores.



In the "other" category, responses included offices or industrial development that could support Raymond's tax base (3), a pharmacy, senior housing, sidewalks, wider road shoulders, and residential subdivisions set back from main roads.



• What type of development would you like to see in these areas?

Respondents were asked an open-ended question about what kind of transportation improvements they'd like to see in the area. Comments focused on the need to improve roads, with sidewalks and shoulders for walking and biking, as well as traffic calming methods to improve safety and reduce speeds, and the lack of a bus.

organized bicycle Raymor expected Regional move don't businesses. rossings corridors pedestrians feel P Bike/walking on. Public developed and	e slower F aths areas	reeling boat limits senior 3 Paths. Rd. roac	oriented	Buses soft road Windham.
sidewalks!!! cross put previously services Side E	a lanes walk it. walk it. estrian clear risking control. drive	Bikek wider village tra road. routes. booms	I'd and/or US Small sh traffic ansportation ilis congested season	Webbs tourist Mill's storages uttles. stated life. shoulder St e Safe permanent rous. used. Regions

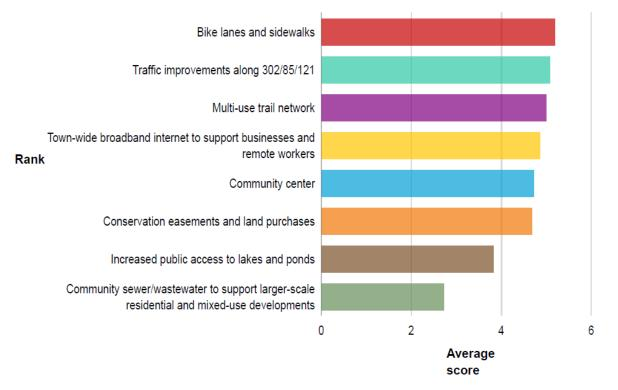
• What kind of transportation improvements would you like to see in this area?

Respondents were asked what places along the transportation corridors should stay the same as they are today. The most common response was everything (26 comments), followed by natural resources (8.)

Respondents were asked what green spaces, parks, natural areas, or water access points that should be conserved along the transportation corridors. The most popular responses were everything (20). Other responses included water access points (7), water quality protection (3), and trails (2.)

Other Questions

Respondents were asked to prioritize a list of infrastructure improvements for the town of Raymond. The top-ranked improvement was bike lanes and sidewalks. Traffic improvements and a multi-use trail network were closely ranked second and third. The lowest ranked priority was community sewer/wastewater system to support denser development.



Infrastructure Priorities

Respondents were asked if there are other places in Raymond appropriate for growth. About 20 responses said no growth at all is appropriate. Other responses included the areas mentioned in the survey, as well as additional locations.

Specific places cited for growth included:

- North Raymond Rd (2)
- "Near Kindred, farther north near Gray"
- "Along Rt. 85 adjacent to 302 for residential, multifamily housing, apartment, affordable, senior, etc."
- "Possible off 121 and RT 85 like the new Holly hill development which is hidden back from the road and is a lovely development"
- "Possibly along Rte. 85 and Rte. 121 areas"
- 302 corridor
- "Create community hub by schools and likely future community center at JSMS. Link to other parts of town via improved bike and walking trails. Develop 302 corridor north of 121 intersection."
- "Focus should be on 302/Main St/Mill St/Webs Mill"
- "I would like to see the core 302 area improved in terms of small businesses (more diversity). I would like to see the Webbs Mills area be the place for mixed use, a community center added, and additional small businesses (retail) and office space"
- "The east or non lake side of route 302 is the natural and logical area for growth."
- "I hope ER Clough's can be transformed to serve the community as a community center or other third space, such as a café"

- "The area along Main Street has a lot of potential to be a walkable commercial area."
- "East Raymond, near fire department"
- The more rural areas of town so that growth is spread out and not concentrated to areas that are already congested.

Respondents were asked if there are other places in Raymond that should be preserved or protected. The majority of responses cited natural resources and water bodies generally. Specific answers included:

- All lakes
- Large undeveloped areas
- Rattlesnake Mountain
- Tenney River
- Hawthorne House
- The rural area around Clearwater drive

Finally, respondents were asked if there were any other ideas they wanted to share. Out of 79 responses, 26 (33%) were about limiting development in general and keeping Raymond the way it is. Other responses included diverse ideas.

Community

- Another town event/festival, like a summer event called "Everybody Loves Raymond"
- Gathering place for seniors
- Community center

Transportation

- A bike/running path that runs the length of Cape Road (3 mentions)
- Bike paths throughout town
- Traffic speed on North Raymond Rd, Raymond Hill Road, Ledge Hill Road, Valley Rd, Spiller Hill.

Economy and Infrastructure

- Support for small businesses
- More small businesses, maybe on Main St
- Support home business owners, hold meet-ups
- Improve cell phone transmission towers; coverage here is terrible.

Natural Resources

• Water access in the Cape

Town Resources:

- More funding for Fire/Rescue
- Better town communications

Growth and Housing

- Develop village residential off Route 85 and around Mill Street, and make it more walkable and safe for kids to ride bikes
- Require more trees/buffers in new development
- Limits on seasonal homes/short-term rentals
- I'd like to see our Main Street area become more of a mixed use residential/commercial area w. coffee shops and art galleries--a place to walk around and to enjoy.
- Stricter private road standards

Conclusions

Confirming the conclusions of the visioning work, Raymond residents highly value their town's natural resources and water bodies, the rural look and feel, and the small-town community, and feel strongly about the need to protect and preserve these aspects. Protecting open space and forested areas, especially in the town's large undeveloped blocks, and protecting water quality, must be prioritized.

Transportation is a town-wide issue, with residents commenting on the need for better road safety in response to all scenarios and questions about areas throughout Raymond. Walking and biking infrastructure should be improved throughout town, with sidewalks and bike lanes or wide road shoulders, depending on context.

Residents overwhelmingly support Raymond's small business community, like the Good Life Market and the Mosquito, and prefer to see continued encouragement of small businesses in Raymond's commercial areas. These local businesses set Raymond apart from Windham with its big box stores and regional chains. Small business and restaurant growth may be appropriate in the town's historic village areas and rural crossroads, providing places to go that are not on the busy 302 corridor.

Raymond residents are generally interested in having more community gathering spaces or public spaces in town.

In the online survey, about 25% of responses to each question reflected the desire to limit new development or disallow any new development. These concerns should be taken into account when developing the Future Land Use Plan. People like Raymond the way it is, and while change is inevitable, preserving Raymond's most important features must be a priority.

Future Land Use Areas

The 302 corridor is a persistent problem for many Raymond residents, with traffic issues that escalate during the summer months, crowding that impacts locals, and concerns about Sebago Lake water quality issues due to development close to the lake. At the same time, the 302 area

has existing infrastructure and zoning that makes it a logical place for commercial and mixeduse development to continue to occur here. The Future Land Use Plan should prioritize investment and improvement in this area for traffic calming, bicycle and pedestrian access, connections between parks and water access points, and water quality protection.

Raymond Village has a treasured village feel, with valued historic architecture and anchored by gathering places like the library and the community garden. The historic village environment here should be preserved as well as supported, and could be appropriate for more neighborhood stores as a historic village would have had in the past. The parks, water access points, and athletic facilities in this area should be protected and could be improved through better connections for pedestrians and bicyclists.

The Webbs Mills Road area, where the town office, public works building, and elementary and middle school campuses are, is also the site of a historic village. Residents value the historic buildings in this area as well as the rural feel and the scenic views. Webbs Mills could be appropriate for some small neighborhood businesses, as were located here historically. The presence of municipal buildings makes this a good place for additional community gathering spaces or public spaces. If Jordan Small Middle School closes, it could present an opportunity for reuse in this way.

North Raymond's rural landscape, habitat, and natural resources are important to protect and preserve. Some respondents suggested that because this area contains lots of undeveloped land, it might be a good place for appropriately-scaled residential development, possibly in a village style clustered to protect open space. Others strongly opposed such ideas.

Along Raymonds transportation corridors - Route 121 and Route 85 - respondents indicated they don't want to see much change here from the existing pattern of single-family homes. Some respondents indicated this is a good area for residential growth in subdivision off of main roads. Others mentioned the existing industrially-zoned property in this area and suggested that area could be a good location for additional office or industrial use.