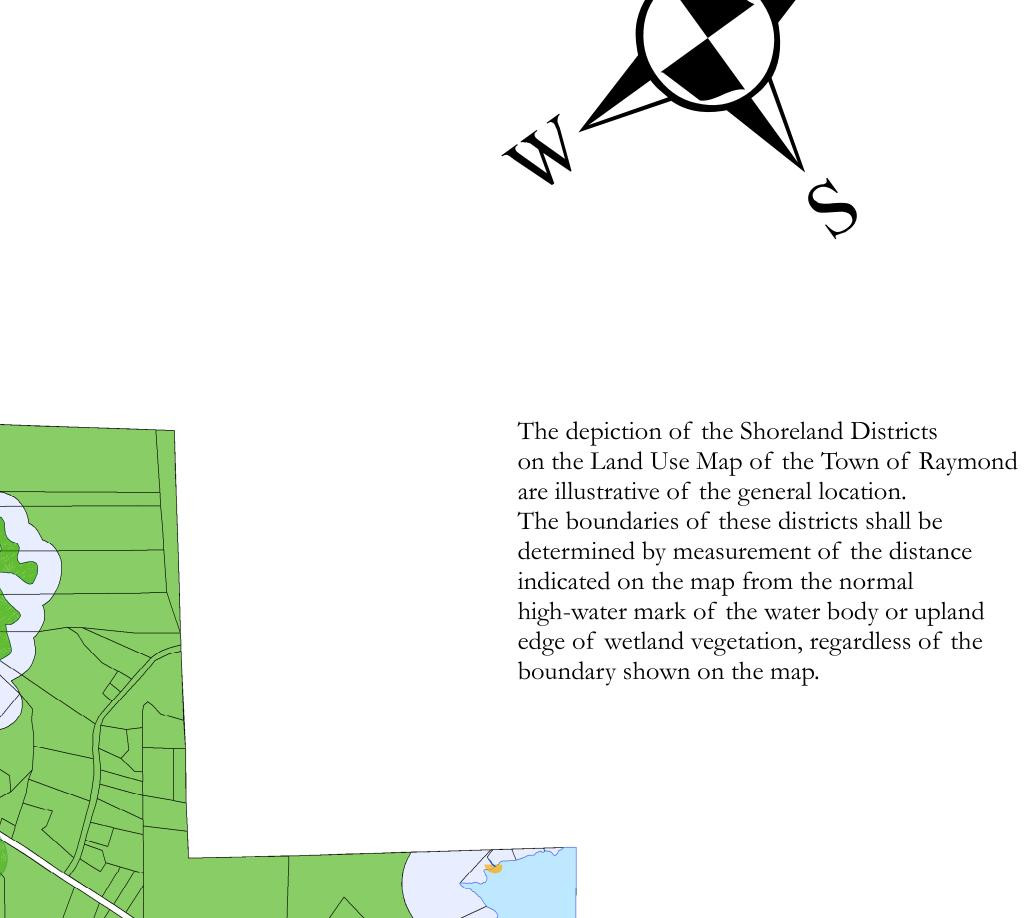
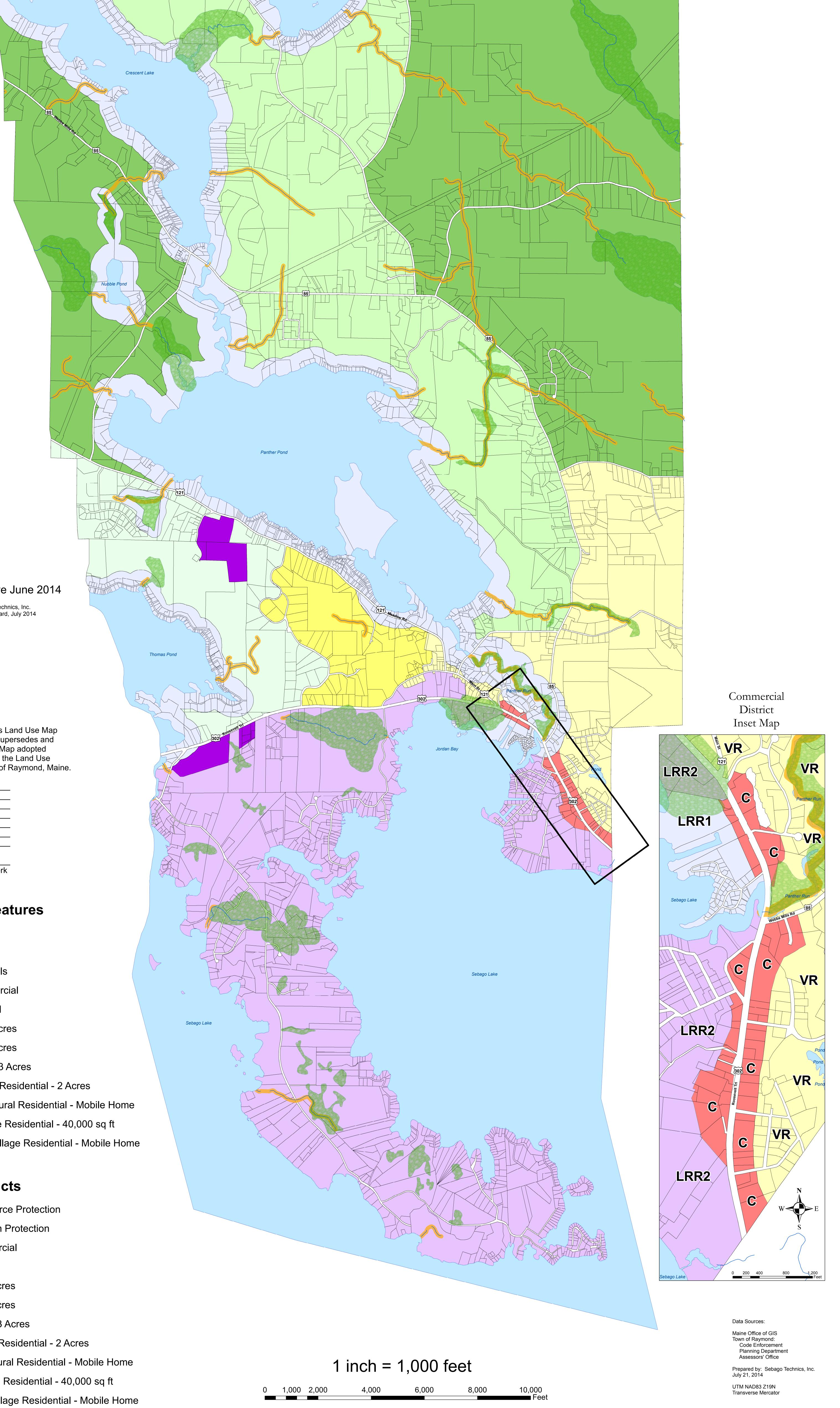
## Town of **Raymond, Maine** Official Land Use Map

Raymond Pond



Notched Pond

Notched F



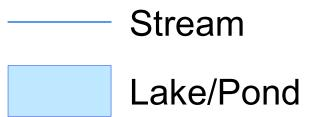
## Base map effective June 2014


Map produced by Sebago Technics, Inc. for the Raymond Planning Board, July 2014

This is to certify that this Land Use Map adopted June 3, 2014 supersedes and replaces the Land Use Map adopted July 10, 2013 as part of the Land Use Ordinance of the Town of Raymond, Maine.

Attested to by Town Clerk

## **Base Map Features**





## **Zoning Districts**

